Year 1: Coast to Coast

What do we already know?

In Year 1, we have used our local knowledge to create maps using locational and direction language. We have also begun to investigate human and physical geographical fea-

Geographical Skills and Fieldwork

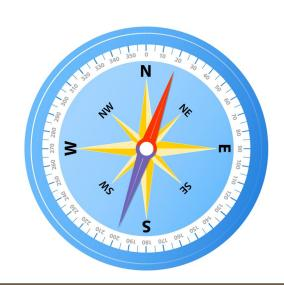
Use world maps, atlases and globes to identify the United Kingdom and its countries, as well as the countries, continents and oceans.

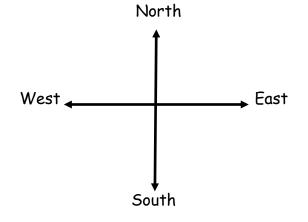
Use locational and directional language.

Describe the location of features and routes on a map.

Use simple fieldwork and observational skills to study the geography of ?????? and the key human and physical features of its surrounding environment.

Direction and Location Vocabulary			
Key Word	Definition		
Compass	A device which uses magnets to show the directions North, South, East and West.		
Direction	The route someone needs to take or is taking.		
Directional language	Words that show the direction of something. E.g. left, right, up, down.		
Locational language	Words that show location. E.g. near, far.		
Human features	Aspects of our environment that is built by humans (manmade). E.g. lighthouse at the beach.		
Physical features	Aspects of our environment that is 'natural'. E.g. the sand at the beach.		
Aerial photograph	A photo taken from above (bird's eye view)		





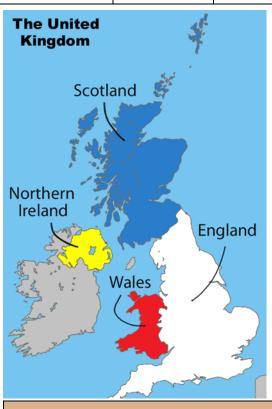
I will know at the end of the project...

- 1. I will be able to name and locate the world's seven continents and five oceans.
- 2. I will be able to name, locate and identify characteristics of the four countries and capital cities of the United Kingdom and its surrounding seas.
- 3. I will be able to use observational skills to identify human and physical features.

Year 1: Coast to Coast

Location	City	County	Country	Sovereign State
Shirley	Southamp- ton	Hampshire	England	United Kingdom

Key Vocab		
United Kingdom		
England		
Scotland		
Wales		
Northern Ireland		
Africa		
Australia		
Europe		
Asia		
North America		
South America		
Antarctica		



Key Facts		
The UK is a sovereign state with four countries that have capital cities.		
There are 5 oceans.		
There are 7 continents.		
The UK is surrounded by 3 seas and 1		
ocean		

Continents and Oceans
Arctic Ocean
North America Atlantic Ocean Asia
Africa Ocean
Pacific Ocean Ocean Australasia
Southern Ocean
Antarctica

Key Vocab	Key Vocab
Pacific	Cardiff
Arctic	Belfast
Antarctic/Southern	Irish Sea
Atlantic	North Sea
Indian	English Channel
London	British Isles
Edinburgh	Great Britain